#### **ATTACHMENT B**

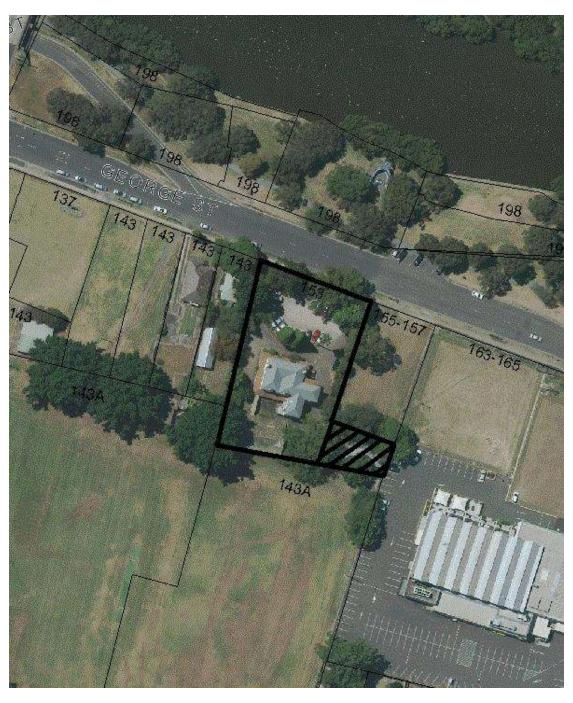
# PROPOSED AMENDMENTS TO LAND RESERVATION ACQUISITION MAPS PARRAMATTA LOCAL ENVIRONMENTAL PLAN 2011 AND PARRAMATTA CITY CENTRE LOCAL ENVIRONMENTAL PLAN 2007

Map Ref	Address	Page
Мар 1	153 George Street	1
Map 2	1 Park Road, Rydalmere	2
Map 3	3 Mountford Avenue, Guildford	3
	7 Mountford Avenue, Guildford	
	13 Grassmere Street, Guildford	
	15 Grassmere Street, Guildford	
Мар 4	3 Barbers Road, Guildford	4
Map 5	187A Kissing Point Road, Dundas	5
	189 Kissing Point Road, Dundas	
	191 Kissing Point Road, Dundas	
	193 Kissing Point Road, Dundas	
Мар 6	4 Wellington Road, South Granville	6
	16 Wellington Road, South Granville	
Мар 7	31 Prospect Street, Rosehill	7
Мар 8	124 O'Connell street, North Parramatta	8
Мар 9	51 Marion Street, Harris Park	9
	53A Marion Street, Harris Park	
Map 10	87 Park Road, Rydalmere	10
	87A Park Road, Rydalmere	
Мар 11	338 Victoria Road, Rydalmere	11
Map 12	2 Crimea Street, Parramatta	12
Map 13	85 Thomas Street, Parramatta	13
	89 Thomas Street, Parramatta	
	91 Thomas Street, Parramatta	
	93 Thomas Street, Parramatta	
	95 Thomas Street, Parramatta	
Map 14	191Z Old Windsor Road, Old Toongabbie	14
Map 15	110F Model Farms Road, Winston Hills	15
Map 16	54 Eastwood Avenue	16
Мар 17	33 Bolton Street, Guildford	17
	35 Bolton Street, Guildford	
	37 Bolton Street, Guildford	
	39 Bolton Street, Guildford	
	42 Station Street, Guildford	
	44 Station Street, Guildford	
	46 Station Street, Guildford	
	48 Station Street, Guildford	
Мар 18	58 Darcy Road, Wentworthville	18
	60 Darcy Road, Wentworthville	
	60A Darcy Road, Wentworthville	

Map Ref	Address	Page
	62 Darcy Road, Wentworthville	
	64 Darcy Road, Wentworthville	
	66A Darcy Road, Wentworthville	
Map 19	79 - 83 Great Western Highway, Parramatta	19
Map 20	42 Redbank Road, Northmead	20
	44 Redbank Road, Northmead	
Map 21	32 Onslow Street	21
	34 Onslow Street	
	36 Onslow Street	
Map 22	19 Joseph Street, Rydalmere	22
Map 23	27 Dixmude Street, South Granville	23
Map 24	55 Lydbrook Street, Westmead	24
Map 25	59 Evans Road, Dundas Valley	25
Map 26	82 – 88 Phillip Street	26
	82A Phillip Street	
	90 Phillip Street	
Map 27	118 Church Street	27
Map 28	109A Wigram Street, Harris Park	28
	9 Parkes Street, Harris Park	
Map 29	26 Parkes Street, Harris Park	29
	28 Parkes Street, Harris Park	
	30 Parkes Street, Harris Park	
Map 30	21 Parkes Street, Harris Park	30
Map 31	63 Church Street, Parramatta	31
	83 Church Street, Parramatta	
Map 32	78 Church Street, Parramatta	32
Map 33	5 - 7 Parkes Street, Parramatta	33

#### PROPOSED AMENDMENTS TO LAND RESERVATION ACQUISITION MAPS - PARRAMATTA LEP 2011 – Existing reservations proposed to be removed

MAP 1: 153 George Street, Parramatta





Area recommended to be retained as a reservation



Area recommended to be removed from the Land Reservation Acquisition Map (Local Open Space) and rezoned from RE1 (Public Recreation) to RE2 (Private Recreation).

MAP 2: 1 Park Road, Rydalmere





Area recommended to be removed from the Land Reservation Acquisition Map (Local Open Space)

MAP 3: 3 & 7 Mountford Avenue and 13 to 15 Grassmere Street, Guildford





Area recommended to be removed from the Land Reservation Acquisition Map (Local Open Space) and rezoned from RE1 (Public Recreation) to R2 (Low Density Residential).

MAP 4: 3 Barbers Road, Guildford





Area recommended to be removed from the Land Reservation Acquisition Map (Local Environmental Conservation) and rezoned from E2 (Environmental Conservation) to R2 (Low Density Residential).

MAP 5: 187A, 189, 191 & 193 Kissing Point Road, Dundas





Area recommended to be removed from the Land Reservation Acquisition Map (Environmental Conservation) and added to the Natural Resources – Biodiversity Map and the Natural Resources – Riparian Land & Waterways Map.

Rezone subject lands from E2 (Environmental Conservation) and W1 (Natural Waterways) to R2 (Low Density Residential).

MAP 6: 4 and 16 Wellington Road, South Granville





Area recommended to be removed from the Land Reservation Acquisition Map (Environmental Conservation) and rezoned from E2 (Environmental Conservation) and W1 (Natural Waterways) to R2 (Low Density Residential).


Map 7: 31 Prospect Street, Rosehill





Area recommended to be removed from the Land Reservation Acquisition Map (Local Open Space).

Map 8: Part 124 O'Connell Street, North Parramatta





#### PROPOSED AMENDMENTS TO LAND RESERVATION ACQUISITION MAP - PARRAMATTA LEP 2011 – New reservations proposed to be added

MAP 9: Rear of 51 and 53A Marion Street, Harris Park.





Area recommended to be added to the Land Reservation Acquisition Map (Public Car Park).

Rezone lots from unzoned to B1 (Neighbourhood zone) as exhibited under Amendment 9 of PLEP 2011.

MAP 10: Part 87 and part 87A Park Road, Rydalmere





Area recommended to be added to the Land Reservation Acquisition Map (Local Open Space) and rezoned from R3 (Medium Density Residential) to RE1 (Public Recreation).

MAP 11: Part 338 Victoria Road, Rydalmere





Area recommended to be added to the Land Reservation Acquisition Map (Local Open Space) and rezoned from IN1 (General Industrial) to RE1 (Public Recreation).

MAP 12: Part 2 Crimea Street, Parramatta





Area recommended to be added to the Land Reservation Acquisition Map (Local Open Space) and rezoned from R3 (Medium Density Residential) to W1 (Natural Waterways).



Area recommended to be added to the Land Reservation Acquisition Map (Local Open Space) and rezoned from R3 (Medium Density Residential) to RE1 (Public recreation).

MAP 13: Part 85, part 89, part 91, part 93 and part 95 Thomas Street, Parramatta






Area recommended to be added to the Land Reservation Acquisition Map (Local Open Space) and rezoned from R4 (High Density Residential) to RE1 (Public Recreation).



Area recommended to be added to the Natural Resources – Biodiversity Map and the Natural Resources – Riparian Land & Waterways Map.

MAP 14: 191Z Old Windsor Road, Old Toongabbie






Area recommended to be added to the Land Reservation Acquisition Map (Local Open Space) with W1 zoning (Natural Waterways) retained.



Area recommended to be added to the Land Reservation Acquisition Map (Local Open Space) and rezoned from IN1 (General Industrial) to RE1 (Public Recreation).

MAP 15: 110F Model Farms Road, Winston Hills





Area recommended to be added to the Land Reservation Acquisition Map (Local Environmental Conservation) and rezoned from R2 (Low Density Residential) to E2 (Environmental Conservation).

MAP 16: Part 54 Eastwood Avenue, Eastwood





Area recommended to be added to the Land Reservation Acquisition Map (Local Environmental Conservation) and rezoned from R2 (Low Density Residential) to E2 (Environmental Conservation).

MAP 17: Nos. 33, 35, 37 & 39 Bolton Street and Nos. 42 & 44 Station Street, Guildford





Area recommended to be added to the Land Reservation Acquisition Map and rezoned from R3 (Medium Density Residential) to RE1 (Public Recreation).



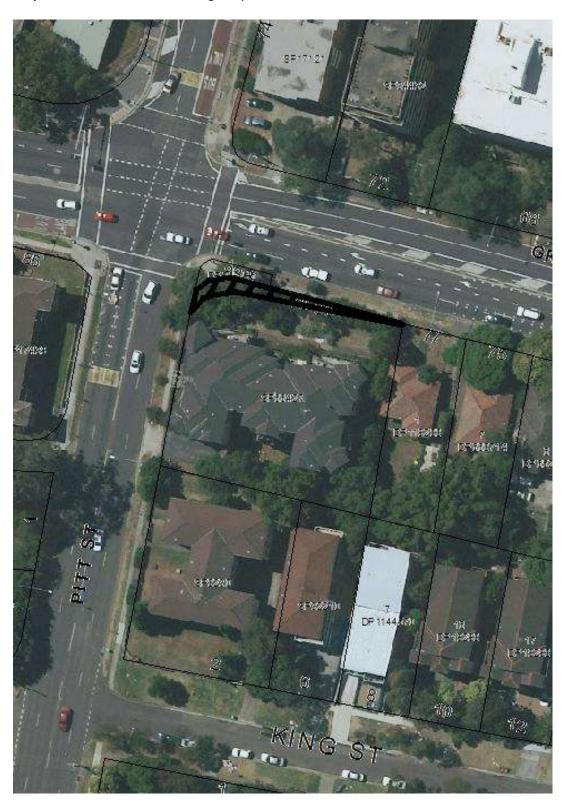
Area to be rezoned from R3 (Medium Density Residential) to RE1 (Public Recreation).

Map 18: 58, 60, 62, 64 & 66A Darcy Road, Wentworthville






Map 19: 79-83 Great Western Highway, Parramatta





Area recommended to be added to the Land Reservation Acquisition Map (Classified Road) and rezoned from R4 (High Density Residential) to SP2 Infrastructure (Classified Road).

MAP 20: Part of Nos. 42 and 44 Redbank Road, Northmead





### AMENDMENTS TO OTHER PARRAMATTA LOCAL ENVIRONMENTAL PLAN 2011 MAPS – excluding the Land Reservation Acquisition Map

MAP 21: 32, 34 & 36 Onslow Street, Granville





Area recommended to be rezoned from R2 (Low Density Residential) to RE1 (Public Recreation).

MAP 22: Part 19 Joseph Street, Rydalmere





Area recommended to be rezoned from W1 (Natural Waterways) to R2 (Low Density Residential) and to be added to the Natural Resources – Biodiversity Map and the Natural Resources – Riparian Land & Waterways Map.

MAP 23: Part 27 Dixmude Street, South Granville





Area currently identified on the Natural Resources – Riparian Land & Waterways Map.



Additional area recommended to be added to the Natural Resources – Riparian Land & Waterways Map.

MAP 24: Part 55 Lydbrook Street, Westmead



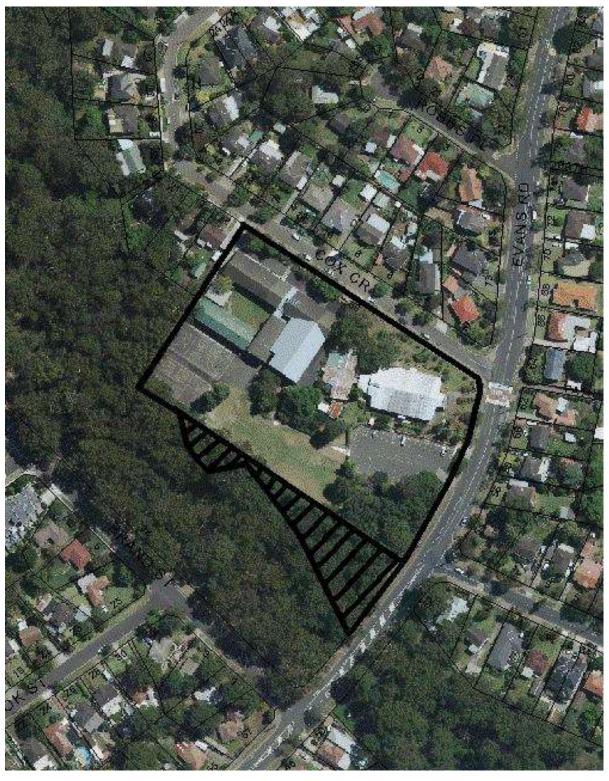


Area recommended to be rezoned from R4 (High Density Residential) to W1 (Natural Waterways)



Area recommended to be rezoned from R4 (High Density Residential) to RE1 (Public Recreation)

MAP 25: Part 59 Evans Road, Dundas Valley






Area recommended to be added to the Natural Resources – Biodiversity Map and the Natural Resources – Riparian Land & Waterways Map.

## PROPOSED AMENDMENTS TO LAND RESERVATION ACQUISITION MAP - PARRAMATTA CITY CENTRE LEP 2007 – Existing reservations proposed to be removed

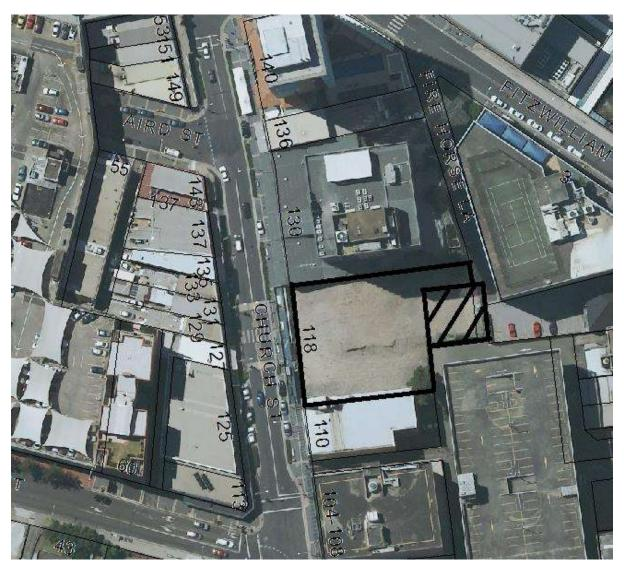
Map 26: Part 82-88, Part 82A and Part 90 Phillip Street, Parramatta.





Area recommended to be removed from the Land Reservation Acquisition Map (Regional Open Space).

MAP 27: Part of No. 118 Church Street, Parramatta.





Area recommended to be removed from the Land Reservation Acquisition Map (Local Road Widening).

Retain B4 zoning on site as publically exhibited under Amendment 9 of PLEP 2011.

#### PROPOSED AMENDMENTS TO LAND RESERVATION ACQUISITION MAP - PARRAMATTA LEP 2011 – New reservations proposed to be added

Map 28: 109A Wigram Street & 9 Parkes Street, Harris Park





Map 29: 26, 28 and 30 Parkes Street, Harris Park





Map 30: 21 Parkes Street, Harris Park






Map 31: 83 and 63 Church Street, Parramatta





Area recommended to be added to the Land Reservation Acquisition Map (Classified Road) and rezone from B5 (Business Development) to SP2 Infrastructure (Classified Road).

Map 32: 78 Church Street, Parramatta





Area recommended to be added to the Land Reservation Acquisition Map (Strategic Bus Corridor) and rezone from B4 (Mixed Use) to SP2 Infrastructure (Strategic Bus Corridor).

Map 33: 5-7 Parkes Street, Parramatta





Area recommended to be added to the Land Reservation Acquisition Map (Strategic Bus Corridor) and rezone from B4 (Mixed Use) to SP2 Infrastructure (Strategic Bus Corridor).